

9130 Galleria Court ● Naples, Florida 34109 Phone (239) 250-3133 FAX 1-(866) 848-5898 www.SAGEFLA.com

COMMERCIAL PROPERTY for SALE

**DESCRIPTION:** 



1700SF Commercial/Industrial Condo—3573 Enterprise Ave, Naples FL 34104

### **Executive Summary:**

- Mixed Use Commercial/Industrial Condo in Naples FL
- 1700+ SF, 85' x 20.2'
- Showroom Area with Glass Front, Dry-walled
- Rear Area partitioned Off with 14' Roll-up for Drive-in Rear Access
- Zoned I— Commercial and Industrial Uses
- Ideal for Light Manufacturing, Wholesale, Distribution, Auto Storage

#### **Attachments:**

- Property Aerial
- Building Photos
- Locator Map
- Reports: Demographics & Income
- Property Legal Description and Tax Information
- Customer Registration Form (for Brokers & Agents)

PRICE:

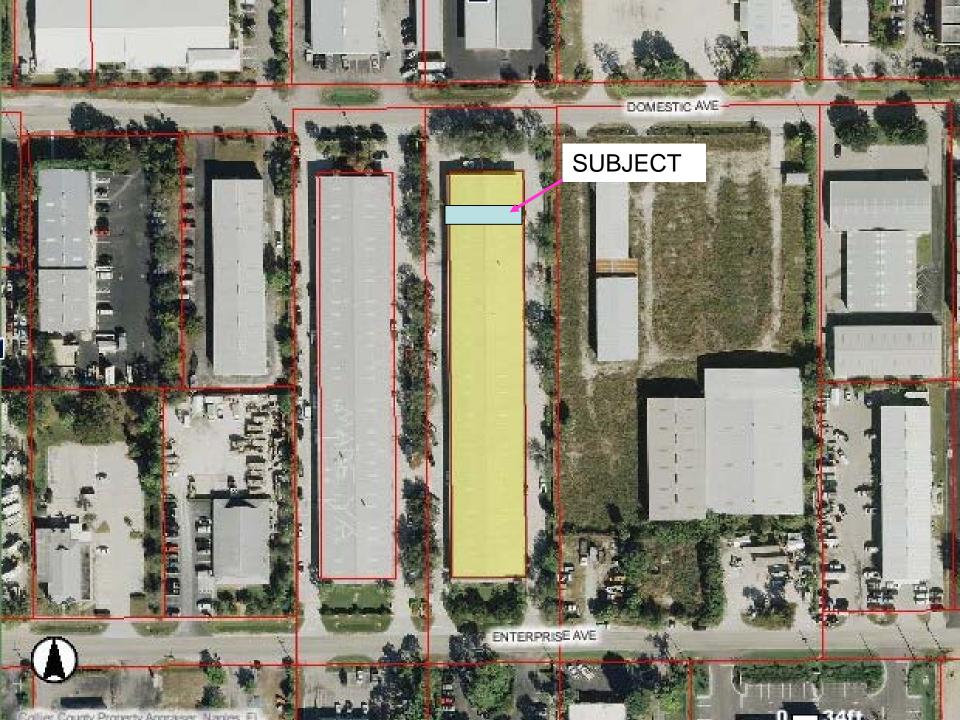
Sale \$93,500 (\$55/SF)

**CONTACT:** 

**GENERAL:** 

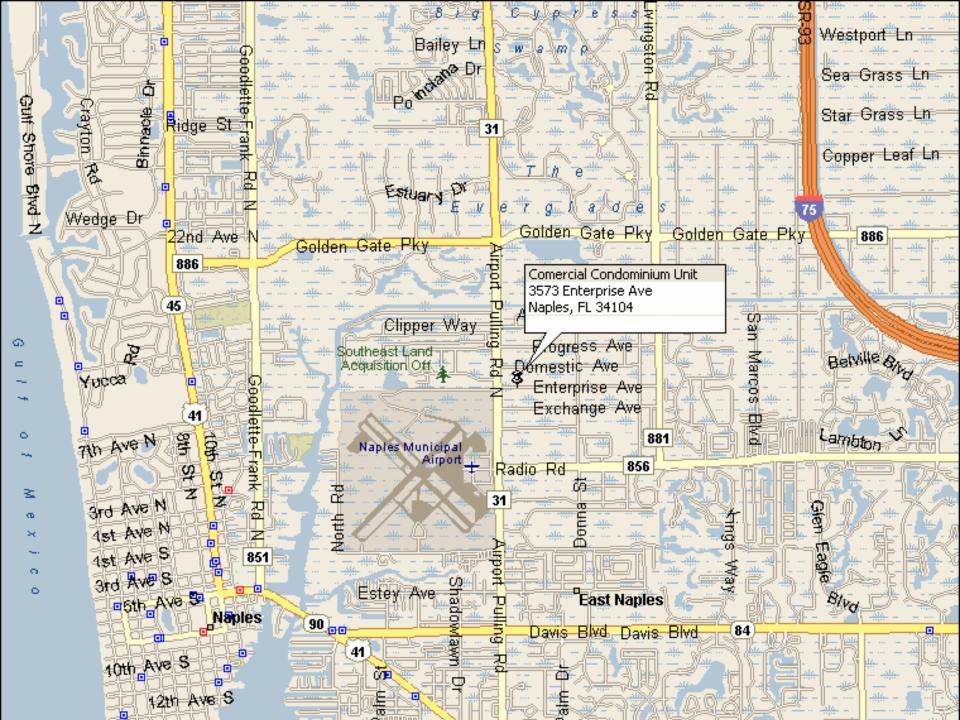
Dick Naedel (239) 250-3133 Dick@SAGEFLA.com

**NOTICE**: All information herein subject to change without notice. Information obtained from Seller and other sources. No warranty is made as to the accuracy, fitness, or suitability of this information for any purpose. No responsibility is taken to ensure that this information is updated beyond initial entry. All pertinent information must be verified by prospective Buyers prior to entering into any transaction.











Prepared By: Dick Naedel, SAGE Commercial

3573 Enterprise Ave						Latitude Longitude	26.1606 -81.7643
Naples, FL 34104		Site Type: R	adius			Radius:	1.0 mile
Summary		2000		2008		2013	
Population		3,227		3,561		3,896	
Households		1,467		1,591		1,742	
Families		914		962		1,031	
Average Household Size		2.20		2.24		2.24	
Owner Occupied HUs		851		980		1,088	
Renter Occupied HUs		616		611		655	
Median Age		37.5		39.5		40.7	
Trends: 2008-2013 Annual Rate		Area		State		National	
Population		1.81%		2.22%		1.23%	
Households		1.83%		2.28%		1.26%	
Families		1.4%		1.99%		1.05%	
Owner HHs		2.11%		2.13%		1.07%	
Median Household Income		3.47%		2.83%		3.19%	
Modian Floudenicia Modific	200		200		201		
Households by Income	Number	Percent	Number	Percent	Number	Percent	
< \$15,000	43	3.0%	41	2.6%	38	2.2%	
\$15,000 - \$24,999	195	13.5%	87	5.5%	44	2.5%	
\$25,000 - \$34,999	194	13.4%	171	10.8%	109	6.3%	
\$35,000 - \$49,999	328	22.7%	254	16.0%	244	14.0%	
\$50,000 - \$74,999	390	27.0%	407	25.6%	466	26.7%	
\$75,000 - \$99,999	149	10.3%	343	21.6%	349	20.0%	
\$100,000 - \$149,999	109	7.5%	185	11.6%	332	19.0%	
\$150,000 - \$199,000	8	0.6%	61	3.8%	72	4.1%	
\$200,000+	31	2.1%	41	2.6%	90	5.2%	
Median Household Income	\$48,086		\$61,868		\$73,376		
Average Household Income	\$61,447		\$78,304		\$94,043		
Per Capita Income	\$26,990		\$33,825		\$40,672		
	200	00	200	08	201	3	
Population by Age	Number	Percent	Number	Percent	Number	Percent	
0 - 4	190	5.9%	209	5.9%	231	5.9%	
5 - 9	194	6.0%	193	5.4%	206	5.3%	
10 - 14	156	4.8%	193	5.4%	205	5.3%	
15 - 19	155	4.8%	181	5.1%	200	5.1%	
20 - 24	190	5.9%	202	5.7%	249	6.4%	
25 - 34	587	18.2%	543	15.2%	553	14.2%	
35 - 44	547	17.0%	578	16.2%	562	14.4%	
45 - 54	424	13.1%	509	14.3%	611	15.7%	
55 - 64	327	10.1%	415	11.7%	481	12.3%	
65 - 74	290	9.0%	290	8.1%	319	8.2%	
75 - 84	146	4.5%	198	5.6%	204	5.2%	
85+	20	0.6%	50	1.4%	74	1.9%	
	200	00	200	08	201	3	
Race and Ethnicity	Number	Percent	Number	Percent	Number	Percent	
White Alone	2,977	92.3%	3,089	86.7%	3,272	84.0%	
Black Alone	45	1.4%	81	2.3%	105	2.7%	
American Indian Alone	8	0.2%	11	0.3%	13	0.3%	
Asian Alone	56	1.7%	78	2.2%	99	2.5%	
Pacific Islander Alone	0	0.0%	0	0.0%	0	0.0%	
Some Other Race Alone	92	2.9%	221	6.2%	304	7.8%	
Two or More Races	49	1.5%	81	2.3%	101	2.6%	
Hispanic Origin (Any Race)	428	13.3%	886	24.9%	1,184	30.4%	

Data Note: Income is expressed in current dollars.

Source: U.S. Bureau of the Census, 2000 Census of Population and Housing. ESRI forecasts for 2008 and 2013.

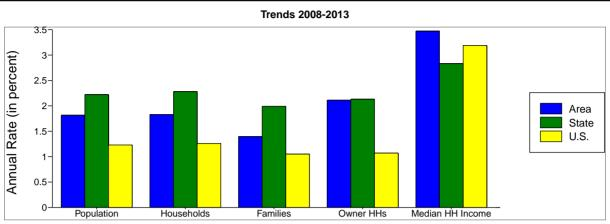


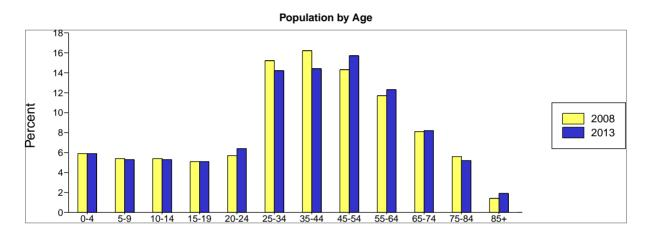
Prepared By: Dick Naedel, SAGE Commercial

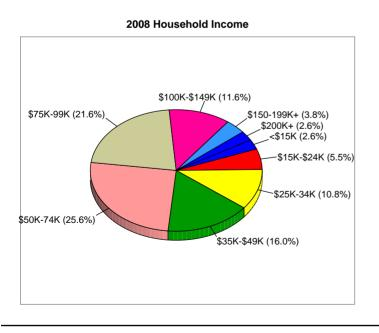
Latitude

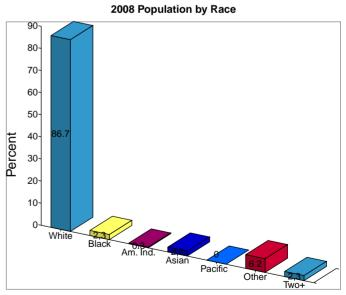
26.1606

3573 Enterprise Ave Longitude -81.7643
Naples, FL 34104 Site Type: Radius Radius: 1.0 mile











Prepared By: Dick Naedel, SAGE Commercial

3573 Enterprise Ave						Latitude Longitude	26.1606 -81.7643
Naples, FL 34104		Site Type: R	adius			Radius:	3.0 mile
Summary		2000		2008		2013	
Population		50,120		56,108		61,499	
Households		23,250		25,865		28,472	
Families		14,409		15,514		16,689	
Average Household Size		2.11		2.13		2.12	
Owner Occupied HUs		16,953		19,332		21,006	
Renter Occupied HUs		6,297		6,533		7,466	
Median Age		49.5		53.5		55.1	
Trends: 2008-2013 Annual Rate		Area		State		National	
Population		1.85%		2.22%		1.23%	
Households		1.94%		2.28%		1.26%	
Families		1.47%		1.99%		1.05%	
Owner HHs		1.67%		2.13%		1.07%	
Median Household Income		3.61%		2.83%		3.19%	
	200	00	200	08	201	3	
Households by Income	Number	Percent	Number	Percent	Number	Percent	
< \$15,000	2,416	10.4%	1,911	7.4%	1,770	6.2%	
\$15,000 - \$24,999	2,851	12.3%	2,216	8.6%	1,696	6.0%	
\$25,000 - \$34,999	3,457	14.9%	2,613	10.1%	1,911	6.7%	
\$35,000 - \$49,999	4,184	18.1%	4,329	16.7%	3,633	12.8%	
\$50,000 - \$74,999	4,434	19.2%	5,373	20.8%	6,893	24.2%	
\$75,000 - \$99,999	2,314	10.0%	3,240	12.5%	3,968	13.9%	
\$100,000 - \$149,999	2,107	9.1%	3,514	13.6%	4,336	15.2%	
\$150,000 - \$199,000	519	2.2%	1,191	4.6%	1,656	5.8%	
\$200,000+	860	3.7%	1,478	5.7%	2,608	9.2%	
Median Household Income	\$45,279		\$57,298		\$68,401		
Average Household Income	\$65,226		\$83,578		\$103,331		
Per Capita Income	\$30,461		\$38,793		\$48,138		
	200	00	200	08	201	3	
Population by Age	Number	Percent	Number	Percent	Number	Percent	
0 - 4	2,136	4.3%	2,283	4.1%	2,474	4.0%	
5 - 9	2,263	4.5%	2,225	4.0%	2,321	3.8%	
10 - 14	2,071	4.1%	2,265	4.0%	2,372	3.9%	
15 - 19	2,045	4.1%	2,246	4.0%	2,454	4.0%	
20 - 24	1,969	3.9%	2,060	3.7%	2,412	3.9%	
25 - 34	5,427	10.8%	4,697	8.4%	4,764	7.7%	
35 - 44	6,438	12.8%	6,210	11.1%	5,876	9.6%	
45 - 54	6,016	12.0%	7,189	12.8%	7,949	12.9%	
55 - 64	6,670	13.3%	8,693	15.5%	10,226	16.6%	
65 - 74	8,335	16.6%	8,632	15.4%	9,877	16.1%	
75 - 84	5,404	10.8%	7,081	12.6%	7,415	12.1%	
85+	1,347	2.7%	2,525	4.5%	3,358	5.5%	
Dana and Ethnicity	200		200		201		
Race and Ethnicity White Alone	<b>Number</b> 45,247	Percent 90.3%	<b>Number</b> 48,064	Percent 85.7%	<b>Number</b> 51,404	Percent 83.6%	
Black Alone	2,220	4.4%	3,427	6.1%	4,196	6.8%	
American Indian Alone	2,220	4.4% 0.2%	3,427 153	0.3%	4,196	0.8%	
Asian Alone	363	0.2%	533	0.3%	693	1.1%	
Pacific Islander Alone	21	0.7 %	37	0.9%	51	0.1%	
Some Other Race Alone	1,119	2.2%	2,370	4.2%	3,132	5.1%	
Two or More Races	1,036	2.2 %	1,524	2.7%	1,844	3.1%	
Hispanic Origin (Any Race)	5,629	11.2%	10,560	18.8%	13,701	22.3%	

Data Note: Income is expressed in current dollars.

Source: U.S. Bureau of the Census, 2000 Census of Population and Housing. ESRI forecasts for 2008 and 2013.

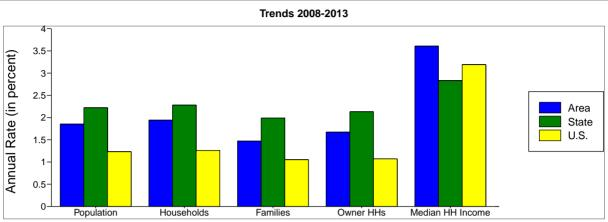


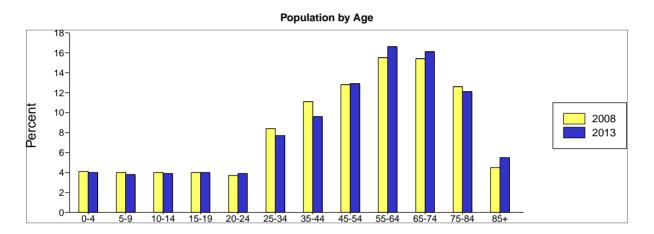
Prepared By: Dick Naedel, SAGE Commercial

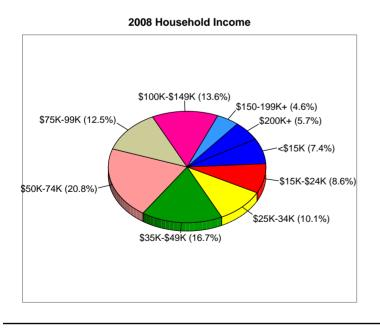
Latitude

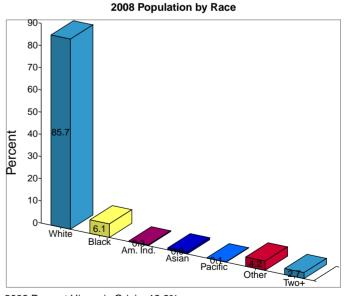
26.1606

3573 Enterprise Ave Longitude -81.7643
Naples, FL 34104 Site Type: Radius Radius: 3.0 mile









## **Property Legal Description**

Street: 3573 Enterprise Avenue, Naples FL 34104

3573 Enterprise A CONDOMINIUM, Unit #72 & #79:

Legal	egal 3573 ENTERPRISE A CONDOMINIUM					
	UNIT 79					
Section	Township	Range	Acres	Map No.	Strap No.	
36	49	25	0	4A36	660575 794A36	

## **Property Taxes**

Sub No.	660575	3573 ENTERPRISE A CONDOMINIUM	Millage Area	Millage Millage
Use Code	4	CONDOMINIUM	153	11.5969

Millage Area: 153 (unincorporated county)

NOTE: Taxes for new Buyer will be computed on new assessed value subsequent to sale.

#### For EACH of Units #72 and #79:

Tot Effect of Cines 1172 and 1175.				
Land Value	\$ 0.00			
(+) Improved Value	\$ 103,080.00			
(=) Just Value	\$ 103,080.00			
(-) SOH Exempt Value	\$ 0.00			
(=) Assessed Value	\$ 103,080.00			
(-) Homestead and other Exempt Value	\$ 0.00			
(=) Taxable Value	\$ 103,080.00			

Using Assessed Value and Millage rate as shown above, with no exemptions, annual taxes compute to:

 $11.5969/1000 \times 2 \times \$103,080 = \$2,390.82$ 

### **Condominium Fees**

Fees = \$1,300 /qtr (managed by R & P Property Management)



FAX Back To: 1-(866) 848-5898

SAGE Commercial Properties & Business Brokerage, Inc.

9130 Galleria Court ● Naples, Florida 34109 ● PH (239) 250-3133 ● FAX 1-(866) 848-5898

PLEASE PRINT CLEARLY

#### FOR BROKERS & AGENTS ONLY

TO: Dick Naedel, Broker

**CUSTOMER REGISTRATION for PROPERTY(IES):** 

• Condominium Unit at 3573 Enterprise Avenue #72 & #79, Naples FL 34104

Below section filled in only if Customer is being registered by a real estate agent or broker:

1. Name of Custo	omer:	
2. Address of Cu	stomer:	
3. Date Registere	ed:	
A. Purpose:	Register Qualified User/Investor/Developer	
B. Registered by	·	(Agent)
		(Firm)
		(Address+Zip)
	(Phone)	(e-mail)
C Registering Ag	ent's Signature	