

17.4+/-A Vacant Land—Immokalee Rd. & Logan Blvd., Naples FL

Executive Summary:

- 17.4+/- Acres Vacant Land—Approx. 640 Front Feet on Immokalee Rd.
- SE Hard Corner of Signalized Intersection of Immokalee & Logan
- Logan Slated to be Extended North to Bonita Beach Blvd.
- East-bound Side of 6-Lane Road (Immokalee Rd.)
- Currently Zoned Non-Agricultural Acreage
- Nearby Upscale Residential Developments
- Features Electricity (FPL), Water (Collier), Phone (Embarq, Comcast, Vonage), Internet (Comcast), Sidewalks
- Some Wetlands

Dick Naedel

• Possible to Re-zone for Commercial Uses

Attachments:

- Property Aerials
- Locator Map
- Photos
- Reports: Demographics & Income
- Property Legal Description and Tax Information


PRICE : CONTACT :

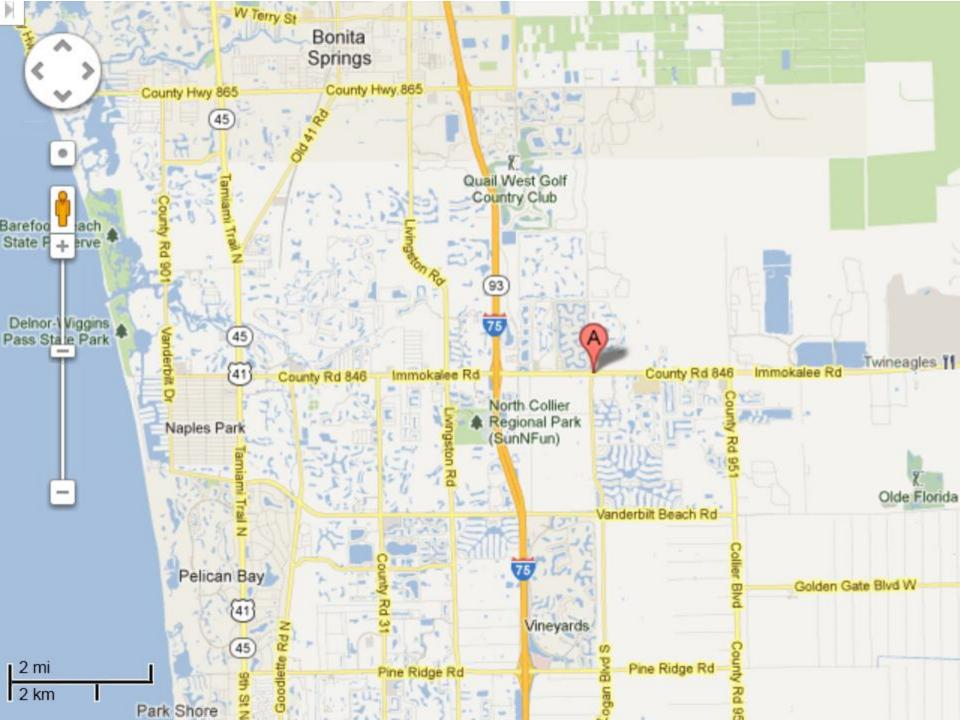
\$3,000,000 (\$172K/Acre)

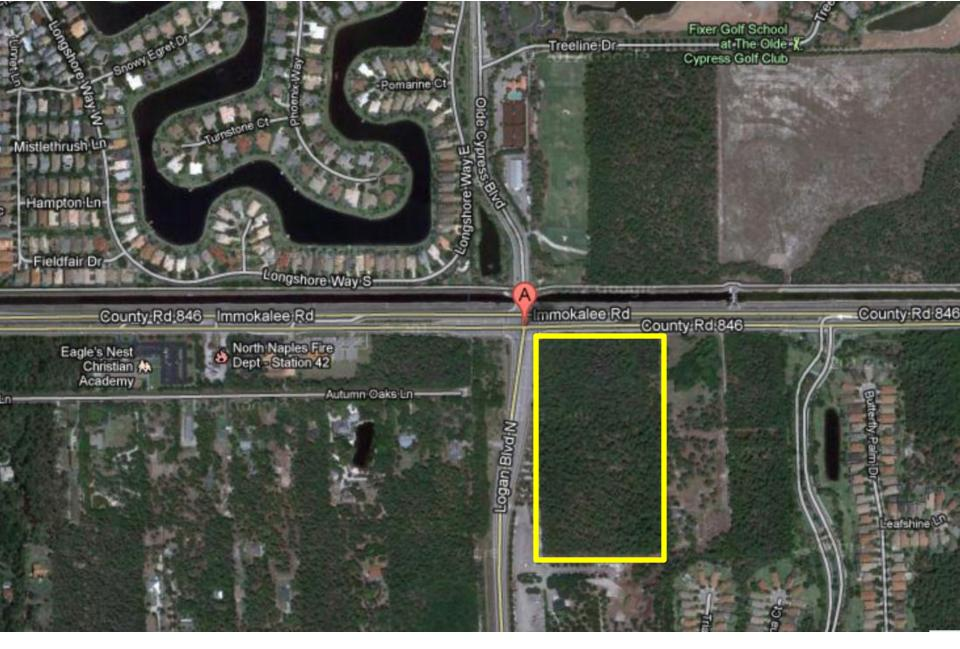
(239) 250-3133 Dick@SAGEFLA.com

NOTICE: All information herein subject to change without notice. Information obtained from Seller and other sources. No warranty is made as to the accuracy, fitness, or suitability of this information for any purpose. No responsibility is taken to ensure that this information is updated beyond initial entry. All pertinent information must be verified by prospective Buyers prior to entering into any transaction.

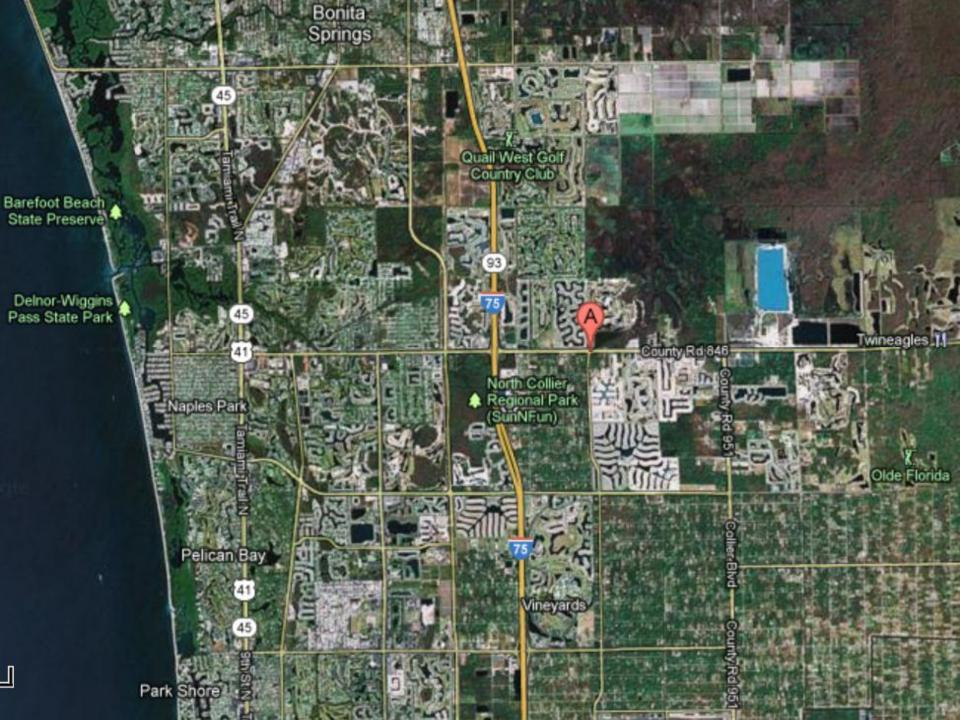
GENERAL :







17.4+/- Acres ● 640+/- Front Feet on Immokalee Rd. (CR 846) ● Logan Blvd. to be Extended North to Bonita Beach Rd. (CR 865) ● Signalized Intersection





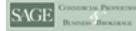


Approximately 640 Front Feet on Immokalee Road at Signalized Intersection

Curbside, Looking East on Immokalee Road



Curbside, Looking South on Logan Boulevard



Demographic and Income Profile

Immokalee Rd & Logan Blvd Naples FL Saturnia Grande Dr, Naples, FL, 34119, Ring: 5 mile radius Prepared by Dick Naedel

Latitude: 26.260811228 Longitude: -81.71626676

Summary		2010		2011		2016
Population		89,937		91,584		96,253
Households		37,964		38,684		40,866
Families		26,213		26,746		28,045
Average Household Size		2.36		2.36		2.35
Owner Occupied Housing Units		26,773		26,809		28,658
Renter Occupied Housing Units		11,191		11,875		12,208
Median Age		46.2		46.5		48.9
Trends: 2011 - 2016 Annual Rate		Area		State		National
Population		1.00%		0.73%		0.67%
Households		1.10%		0.71%		0.71%
Families		0.95%		0.59%		0.57%
Owner HHs		1.34%		0.93%		0.91%
Median Household Income		2.03%		3.59%		2.75%
			2	011	20	016
Households by Income			Number	Percent	Number	Percent
<\$15,000			2,645	6.8%	2,364	5.8%
\$15,000 - \$24,999			2,913	7.5%	2,038	5.0%
\$25,000 - \$34,999			3,077	8.0%	2,242	5.5%
\$35,000 - \$49,999			5,057	13.1%	4,405	10.8%
\$50,000 - \$74,999			8,266	21.4%	10,353	25.3%
\$75,000 - \$99,999			5,193	13.4%	6,747	16.5%
\$100,000 - \$149,999			5,845	15.1%	6,587	16.1%
\$150,000 - \$199,999			2,405	6.2%	2,768	6.8%
\$200,000+			3,283	8.5%	3,361	8.2%
Median Household Income			\$64,765		\$71,613	
Average Household Income			\$90,716		\$101,067	
Per Capita Income			\$38,248		\$42,795	
	2	010	2	011	20	016
Population by Age	Number	Percent	Number	Percent	Number	Percent
0 - 4	4,478	5.0%	4,473	4.9%	4,559	4.7%
5 - 9	4,968	5.5%	5,018	5.5%	5,028	5.2%
10 - 14	5,192	5.8%	5,253	5.7%	5,306	5.5%
15 - 19	5,122	5.7%	5,166	5.6%	4,859	5.0%
20 - 24	4,230	4.7%	4,307	4.7%	4,195	4.4%
25 - 34	8,955	10.0%	9,111	9.9%	9,394	9.8%
35 - 44	10,495	11.7%	10,591	11.6%	10,296	10.7%
45 - 54	12,585	14.0%	12,683	13.8%	11,827	12.3%
55 - 64	12,687	14.1%	13,068	14.3%	14,488	15.1%
65 - 74	12,260	13.6%	12,801	14.0%	16,271	16.9%
75 - 84	6,830	7.6%	6,952	7.6%	7,548	7.8%
85+	2,134	2.4%	2,162	2.4%	2,480	2.6%
	2	010	2	011	20	016
Race and Ethnicity	Number	Percent	Number	Percent	Number	Percent
White Alone	79,399	88.3%	80,788	88.2%	84,157	87.4%
Black Alone	4,053	4.5%	4,117	4.5%	4,702	4.9%
American Indian Alone	190	0.2%	191	0.2%	209	0.2%
Asian Alone	1,326	1.5%	1,340	1.5%	1,598	1.7%
Pacific Islander Alone	20	0.0%	20	0.0%	21	0.0%
Some Other Race Alone	3,304	3.7%	3,443	3.8%	3,805	4.0%
Two or More Races	1,644	1.8%	1,684	1.8%	1,761	1.8%
Hispanic Origin (Any Race)	17,126	19.0%	17,819	19.5%	21,076	21.9%

Data Note: Income is expressed in current dollars.

Source: U.S. Census Bureau, Census 2010 Data. Esri forecasts for 2011 and 2016.

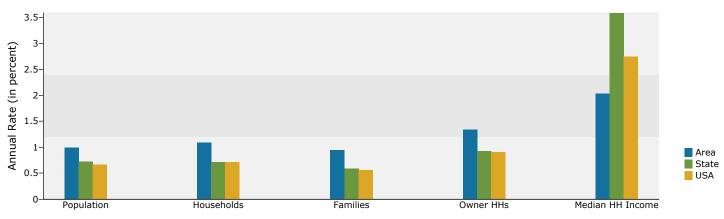


Demographic and Income Profile

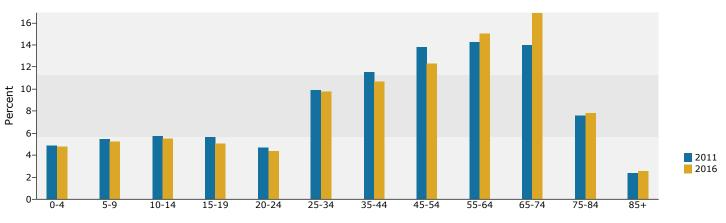
Immokalee Rd & Logan Blvd Naples FL Saturnia Grande Dr, Naples, FL, 34119, Ring: 5 mile radius Prepared by Dick Naedel

Latitude: 26.260811228 Longitude: -81.71626676

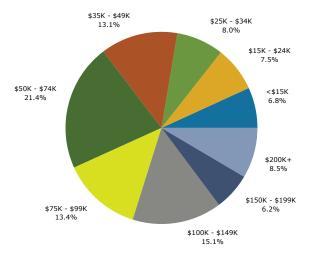
Trends 2011-2016



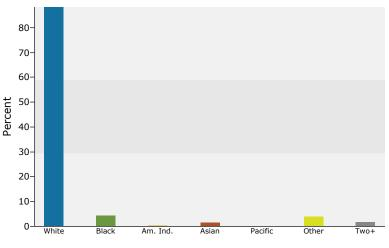
Population by Age



2011 Household Income



2011 Population by Race

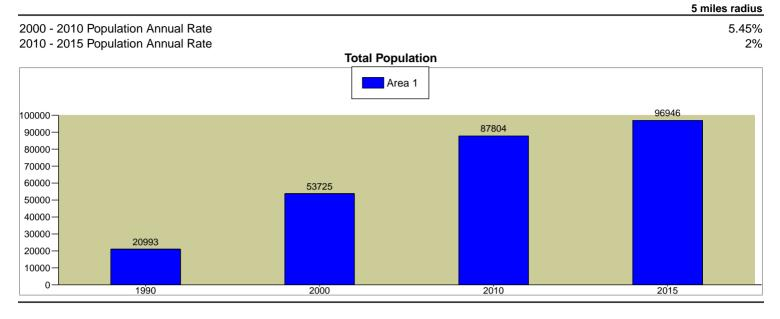


2011 Percent Hispanic Origin: 19.5%

Source: U.S. Census Bureau, Census 2010 Data. Esri forecasts for 2011 and 2016.

Prepared by Dick Naedel

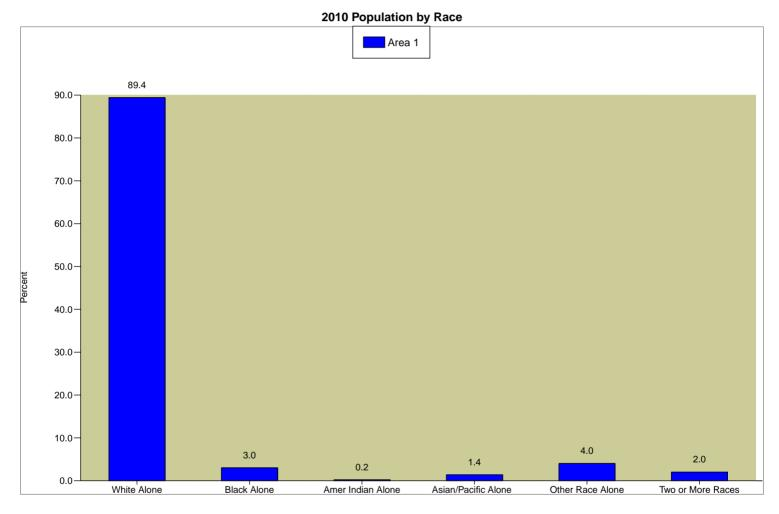
Immokalee Rd & Logan Blvd Na... Saturnia Grande Dr, Naples, FL, 34119 Ring: 5 Miles Latitude: 26.260811 Longitude: -81.716267



Source: U.S. Bureau of the Census, 2000 Census of Population and Housing. Esri converted 1990 Census data into 2000 geography. Esri forecasts for 2010 and 2015.

Prepared by Dick Naedel

Immokalee Rd & Logan Blvd Na Saturnia Grande Dr, Naples, FL, 34119 Ring: 5 Miles	Latitude: 26.260811 Longitude: -81.716267		
	5 miles radius		
2000 Population by Sex			
Males	49.1%		
Females	50.9%		
2010 Population by Sex			
Males	48.5%		
Females	51.5%		
2015 Population by Sex			
Males	48.4%		
Females	51.6%		



2010	Hispanic	Origin
------	----------	--------

SVGE Constant Protocols

2010 Population 25+ by Educational Attainment	
Total	66,128
Less than 9th Grade	3.1%
9th - 12th Grade, No Diploma	5.7%
High School Graduate	26.1%
Some College, No Degree	20.1%
Associate Degree	6.5%
Bachelor's Degree	23.7%
Graduate/Professional Degree	14.8%

Data Note: Persons of Hispanic Origin may be of any race.

Source: U.S. Bureau of the Census, 2000 Census of Population and Housing. Esri forecasts for 2010 and 2015.

18.4%

Prepared by Dick Naedel

Immokalee Rd & Logan Blvd Na	Latitude: 26.260811
Saturnia Grande Dr, Naples, FL, 34119	Longitude: -81.716267
Ring: 5 Miles	

	5 miles radius
2000 Population by Age	
Total	53,724
0 - 4	5.4%
5 - 9	6.6%
10 - 14	6.5%
15 - 19	5.5%
20 - 24	3.9%
25 - 34	10.6%
35 - 44	15.6%
45 - 54	13.6%
55 - 64	12.8%
65 - 74	12.5%
75 - 84	5.6%
85+	1.3%
2010 Population by Age	
Total	87,803
0 - 4	4.9%
5 - 9	5.2%
10 - 14	5.2%
15 - 19	5.3%
20 - 24	4.1%
25 - 34	8.9%
35 - 44	11.1%
45 - 54	15.1%
55 - 64	16.2%
65 - 74	13.7%
75 - 84	8.0%
85+	2.4%
2015 Population by Age Total	96,945
0 - 4	4.7%
5 - 9	5.0%
	5.0%
10 - 14	
15 - 19	4.6%
20 - 24 25 - 34	4.1%
	9.2%
35 - 44	9.9%
45 - 54	13.4%
55 - 64	17.1%
65 - 74	16.0%

Median Age

2000 2010 2015

75 - 84

85+

Source: U.S. Bureau of the Census, 2000 Census of Population and Housing. Esri forecasts for 2010 and 2015.

8.2% 2.6%

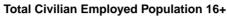
42.3

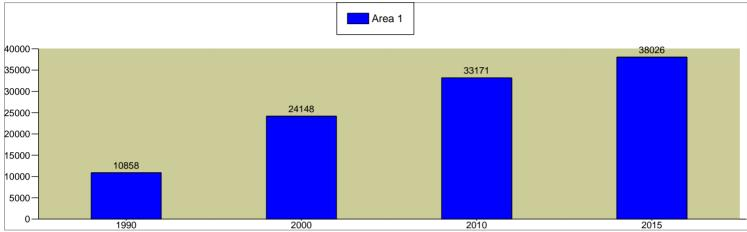
48.6

50.9

Prepared by Dick Naedel

Immokalee Rd & Logan Blvd Na Saturnia Grande Dr, Naples, FL, 34119 Ring: 5 Miles	Latitude: 26.260811 Longitude: -81.716267
	5 miles radius
2000 - 2010 Civilian Employed Population 16+ Annual Rate	3.49%
2010 - 2015 Civilian Employed Population 16+ Annual Rate	2.77%





Source: U.S. Bureau of the Census, 2000 Census of Population and Housing. Esri converted 1990 Census data into 2000 geography. Esri forecasts for 2010 and 2015.

SVGE Constant Protocols

Prepared by Dick Naedel

Immokalee Rd & Logan Blvd Na	Latitude: 26.260811
Saturnia Grande Dr, Naples, FL, 34119	Longitude: -81.716267
Ring: 5 Miles	

	5 miles radius
2000 Employed Population 16+ by Industry	
Total	24,149
Agriculture/Mining	0.8%
Construction	11.8%
Manufacturing	4.1%
Wholesale Trade	2.2%
Retail Trade	14.9%
Transportation/Utilities	3.3%
Information Finance/Insurance/Real Estate	1.8% 10.2%
Services	47.3%
Public Administration	3.4%
2010 Employed Population 16+ by Industry	
Total	33,172
Agriculture/Mining	1.4%
Construction	12.7%
Manufacturing	2.4%
Wholesale Trade	1.9%
Retail Trade	13.8%
Transportation/Utilities	3.0%
Information	1.2%
Finance/Insurance/Real Estate	10.5%
Services	49.8%
Public Administration	3.5%
2000 Employed Population 16+ by Occupation	
Total	24,150
White Collar	65.6%
Management/Business/Financial	16.4%
Professional	17.9%
Sales	16.8%
Administrative Support	14.4%
Services	17.1%
Blue Collar	17.3%
Farming/Forestry/Fishing	0.4%
Construction/Extraction	7.2%
Installation/Maintenance/Repair	2.7%
Production Transportation/Material Maying	3.2%
Transportation/Material Moving	3.8%
2010 Employed Population 16+ by Occupation	
Total	33,173
White Collar	62.6%
Management/Business/Financial	16.1%
Professional	18.4%
Sales	16.6%
Administrative Support	11.6%
Services	20.5%
Blue Collar	17.0%
Farming/Forestry/Fishing	0.9%
Construction/Extraction	8.0%
Installation/Maintenance/Repair	2.8%
Production	1.9%
Transportation/Material Moving	3.3%

Data Note: Detail may not sum to totals due to rounding.

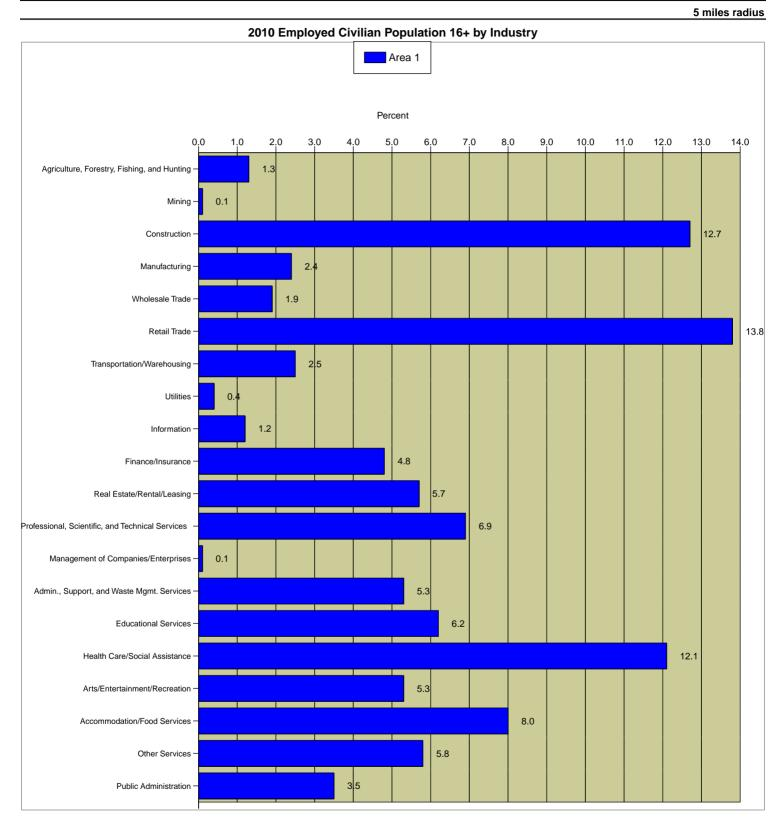
Source: U.S. Bureau of the Census, 2000 Census of Population and Housing. Esri forecasts for 2010 and 2015.

Prepared by Dick Naedel

Immokalee Rd & Logan Blvd Na... Saturnia Grande Dr, Naples, FL, 34119 Ring: 5 Miles

SVGE Constant Protocols

Latitude: 26.260811 Longitude: -81.716267



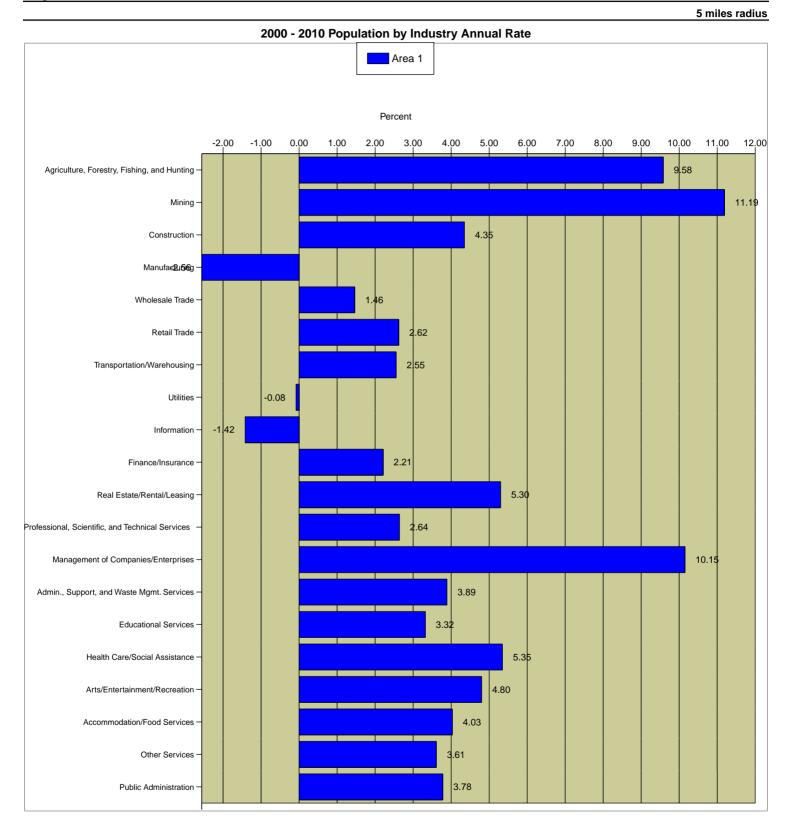
Data Note: Industry descriptions based on 2000 Census of Population and Housing definitions.

Source: Esri forecasts for 2010.

Prepared by Dick Naedel

Immokalee Rd & Logan Blvd Na... Saturnia Grande Dr, Naples, FL, 34119 Ring: 5 Miles

Latitude: 26.260811 Longitude: -81.716267



Data Note: Industry descriptions based on 2000 Census of Population and Housing definitions.

Source: Esri forecasts for 2010.

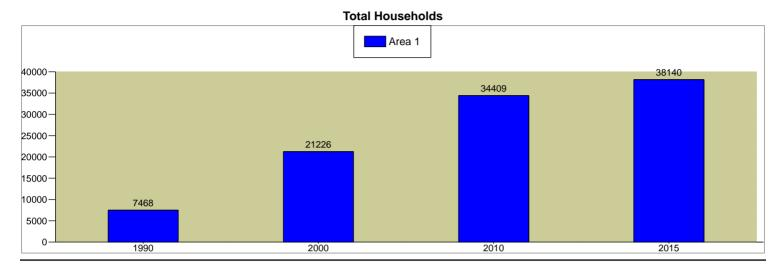
Prepared by Dick Naedel

Immokalee Rd & Logan Blvd Na... Saturnia Grande Dr, Naples, FL, 34119 Ring: 5 Miles

SVGE Constant Protocols

Latitude: 26.260811 Longitude: -81.716267

Strike 5 miles radius 2000 - 2010 Households Annual Rate 5.36% 2010 - 2015 Households Annual Rate 2.08%

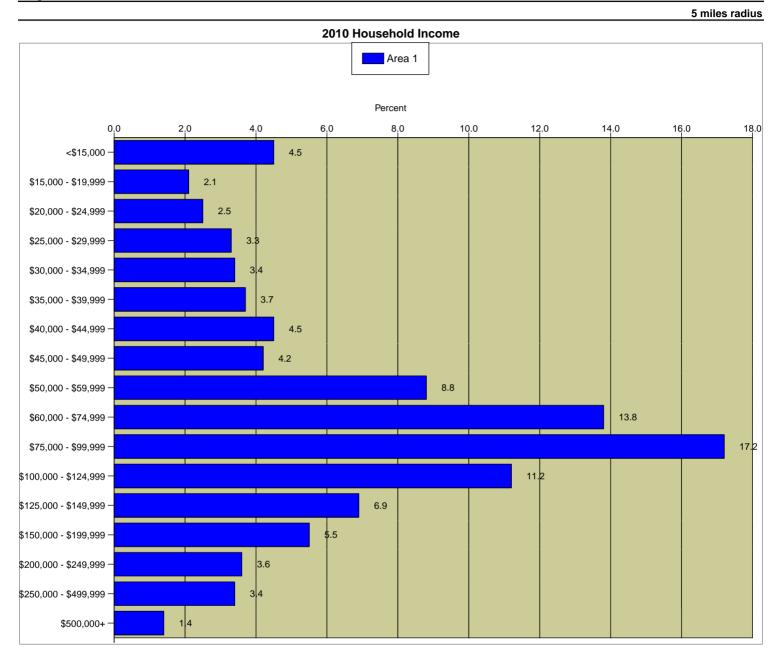


Source: U.S. Bureau of the Census, 2000 Census of Population and Housing. Esri converted 1990 Census data into 2000 geography. Esri forecasts for 2010 and 2015.

Prepared by Dick Naedel

Immokalee Rd & Logan Blvd Na... Saturnia Grande Dr, Naples, FL, 34119 Ring: 5 Miles

Latitude: 26.260811 Longitude: -81.716267



Median Household Income

2000	\$57,500
2010	\$74,042
2015	\$81,038
2000 - 2010 Median Household Income Annual Rate	2.77%
2010 - 2015 Median Household Income Annual Rate	1.82%
2010 Median Net Worth	\$288,885

Data Note: Detail may not sum to totals due to rounding. Income represents annual income for the preceding year. Income for 2010 and 2015 is expressed in current dollars, including an adjustment for inflation.

Source: U.S. Bureau of the Census, 2000 Census of Population and Housing. Esri forecasts for 2010 and 2015.

Property Legal Description

Street: Immokalee Rd.& Logan Blvd., Naples FL 34119

Legal: (4 contiguous parcels—17.4+/- A total))

Legal	28 48 26 E1/2 OF S	W1/4 OF						
	NW1/4 OF NW1/4 5 AC OR 1189 PG							
	2052							
Section	Township	Range	Acres <u>*Acreage</u>	Map No.	Strap No.			
28	48	26	5	3B28	482628 003.0003B28	3		
Legal	al 28 48 26 E1/2 OF NW1/4 OF							
	NW1/4 OF NW1/4 LESS N 150FT							
	FOR R/W, LESS TI	HOSE PORTIONS						
	DESC IN ORDER OF TAKING FROM *For more than four lines of Legal Description please call the Property Appraiser's Office.							
Section	Township	Township Range Acres * Acreage Map No. Strap No.						
28	48	26	3.66	3B28	482628 006.0003B28			
Lega	gal 28 48 26 W1/2 OF SE1/4 OF							
	NW1/4 OF NW1/4 5 AC OR 1261 PG							
	1231							
Section	Township	Township Range Acres *Acreage Map No. Strap No.						
28	48	26 5 3B28 482628 016.0003B28						
Legal	28 48 26 W1/2 OF NE1/4 OF							
	NW1/4 OF NW1/4 LESS N 150FT							
	FOR R/W, LESS THOSE PORTIONS							
	DESC IN ORDER OF TAKING FROM *For more than four lines of Legal Description please call the Property Appraiser's Office.							
Section	Township	Range	Acres <u>*Acreage</u>	Map No.	Strap No.			

Owner:

Owner Name	LANYI, WILLIAM A	4		
Addresses	PO BOX 471			
City	POUGHQUAG	State	NY	Zip 12570 - 0000

Property Taxes

Total Assessed Value (2012): \$2,009,025

2012 Taxes: <u>\$11,852</u>

NOTE: Taxes for new Buyer will be computed on new assessed value subsequent to sale.



SAGE Commercial Properties & Business Brokerage, Inc.
9130 Galleria Court ● Naples, Florida 34109 ● PH (239) 250-3133 ● FAX 1-(866) 848-5898

PLEASE PRINT CLEARLY

FOR BROKERS & AGENTS ONLY

TO: Dick Naedel, Broker

CUSTOMER REGISTRATION for PROPERTY(IES):

• 17.4+/- Acres Vacant Land Immokalee Rd. & Logan Blvd.., Naples FL 34119

Below section filled in <u>only if</u> Customer is being registered by a real estate agent or broker:

1. Name of Customer:	
2. Address (city only) of Customer:	
3. Date Registered:	
A. Purpose: <u>Register Qualified User/Investo</u>	r/Developer
B. Registered by:	(Agent)
	(Firm)
	(Address+Zip)
(Phone)	(e-mail)
C. Registering Agent's Signature:	